





### 9<sup>TH</sup> AVENUE EAST CONNECTING LINK

**OPERATIONS COMMITTEE PROJECT UPDATE** 





#### **AGENDA**

- Project Contacts
- Project Objective
- Project Limits
- Scope of Work
- Schedule
- Budget
- Project Outcomes
- Questions

#### **Project Contacts**







Mgr of Engineering Services City of Owen Sound (519) 376-1440 ext. 3300 cwebb@owensound.ca

#### Spencer Hammill, P.Eng.

Engineering Services
City of Owen Sound
(519) 376-1440 ext. 3301
shammill@owensound.ca



#### Mark Figueroa, P.Eng.

Project Manager
Tatham Engineering Limited
(705) 444-2565 ext. 2142
mfigueroa@tathameng.com

#### **Project Objective**



"That existing infrastructure, road and sidewalk needs and deficiencies within the subject length of 9<sup>th</sup> Avenue East be addressed in an environmentally sound manner, in consideration of City standards and policies, infrastructure requirements and active transportation opportunities, with the objective of providing safe and reliable service to the people of Owen Sound."

- 9<sup>th</sup> Ave E Class EA (Completed 2024)

# Phase 1 Looping Watermain

- Provides secondary water supply from 6<sup>th</sup> Street E to 8<sup>th</sup> Street E
- Completed 2023



# Phase 2 Looping Watermain

- Provides secondary water supply from Superior Street to 6<sup>th</sup> Street E
- Completed 2024



# Phase 1 Connecting Link

- 9<sup>th</sup> Avenue E
- 6<sup>th</sup> Street E
- Superior Street
- Construction 2025-2026



# Future Phase Connecting Link

- 9<sup>th</sup> Avenue E
- Schedule to be determined
- Subject to City receiving future Connecting Link funding from MTO



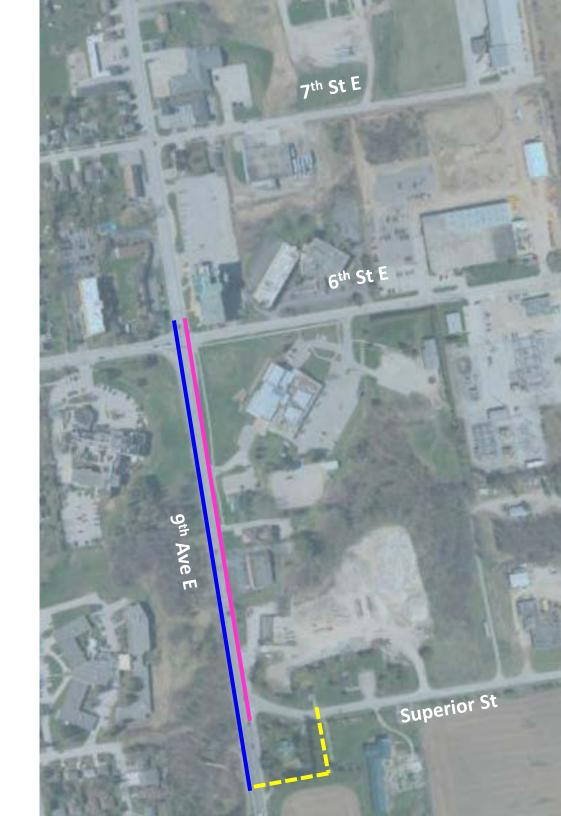
#### What is a Connecting Link?



- "Municipal roads that connect two ends of a provincial highway through a community"
- 9<sup>th</sup> Avenue E is a Connecting Link for Highways 6 and 10
- MTO funding available on eligible projects to cover up to 90% of eligible costs

#### 9th Avenue E

- REPLACE watermain
- REPLACE and UPSIZE storm sewer
  - from Superior Street to 6<sup>th</sup>
     Street E
  - length: 440 metres
- ABANDON watermain on private property
  - 143006 Superior Street



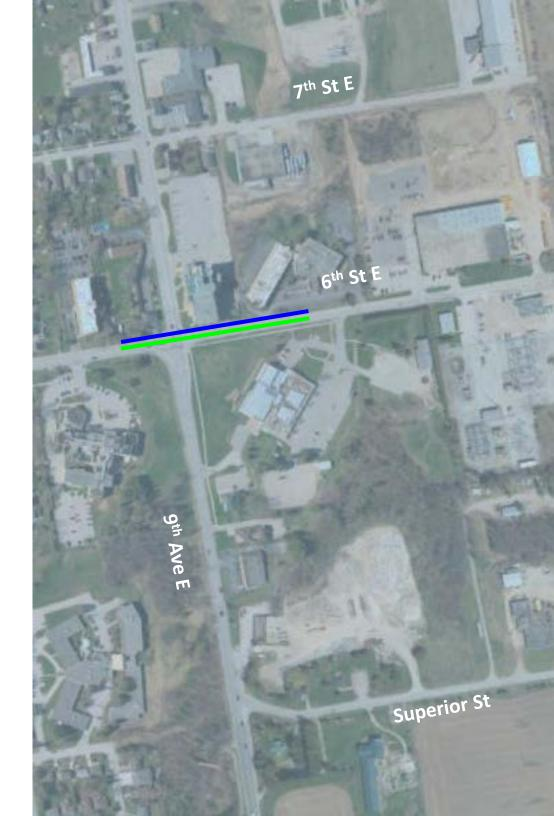
#### 9<sup>th</sup> Avenue E

- REPLACE traffic signals
  - 9<sup>th</sup> Avenue E/6<sup>th</sup> Street E
- ADD sidewalk
  - from mid-block to Superior Street
  - length: 180 metres
- REPLACE asphalt, gravel road base and curbs



#### 6<sup>th</sup> Street E

- REPLACE watermain
- REPLACE sanitary sewer
  - from 9<sup>th</sup> Avenue E to Phase 2
     Looping Watermain limit
  - length: 200 metres
- REPLACE asphalt, gravel road base and south curb



#### **Superior Street**

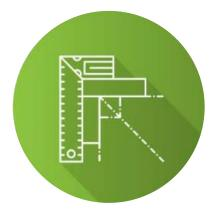
- REPLACE watermain
  - from 9<sup>th</sup> Avenue E to clear
     Superior Street intersection
  - length: 40 metres
- ABANDON watermain on private property
  - 143006 Superior Street
- REINSTATE disturbed areas



#### **Project Schedule**



**Engineering Design** 



Complete

Tender Period



April 2025

**Construction Period** 



July 2025 to November 2026

#### **Project Schedule**

#### **2025 Construction**

- 9<sup>th</sup> Avenue E
  - north limits to Grey County administrative building driveway
- 6<sup>th</sup> Street E

#### **2026 Construction**

- 9<sup>th</sup> Avenue E
  - Grey County administrative building driveway to south limits
- Superior Street



# **Approved Budget**



Total	\$6.145.300
Contingency	\$530,000
Construction	\$4,935,300
Engineering	\$680,000

#### **Project Outcomes**



#### **Above Ground**

- ✓ Corrected asphalt deficiencies
- ✓ Improved aesthetics for gateway to Owen Sound roads, sidewalk, boulevards and new trees planted
- ✓ Improved accessibility at 9<sup>th</sup> Avenue E/6<sup>th</sup> Street E intersection
- ✓ Updated traffic signal timing and detection to reduce traffic delays
- ✓ Improved pedestrian safety on 9<sup>th</sup> Avenue E

#### **Below Ground**

- ✓ Significantly reduced risk of watermain breaks
- ✓ Fewer users affected during a watermain break
- ✓ Properly sized storm sewer on 9<sup>th</sup> Avenue E
- ✓ Minimize backup risk of sanitary sewer on 6<sup>th</sup> Street E



# **QUESTIONS**